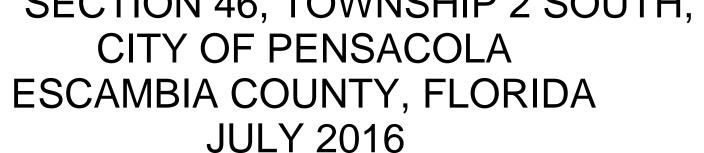
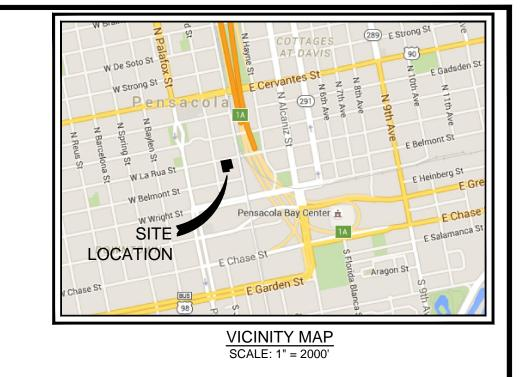
FINAL PLAT OF "A" VILLAGE

A RESUBDIVISION OF LOTS 12 AND 13, AND A PORTION OF LOTS 11, 14, 15, 16 AND 17, ALL IN BLOCK 86, EAST KING TRACT, BELMONT NUMBERING, BEING A PORTION OF SECTION 46, TOWNSHIP 2 SOUTH, RANGE 30 WEST CITY OF PENSACOLA







REBOL-BATTLE & ASSOCIATES Civil Engineers and Surveyors N 80°03'01" E 95.13' (F) 2301 N. Ninth Avenue, Suite 300 Pensacola, Florida 32503

Fax 850.438.0448 EB 00009657 LB7916 OWNER AND DEVELOPER A BAYOU CHIROPRACTIC CENTER, P.A 1018 EAST LA RUA STREET

Telephone 850.438.0400

CIVIL ENGINEER PAUL A BATTLE, P.E.

PENSACOLA, FLORIDA 32501

850-982-0105

PROFESSIONAL SURVEYOR AND MAPPER MARK A. NORRIS, P.S.M.

SITE INFORMATION

VACANT COMMERCIAL PROPERTY REFERENCE NO'S: 00-0S-00-9010-011-086,

& 00-0S-00-9010-014-086

00-0S-00-9010-012-086,

DATE 09-29-06

FLOOD ZONE "X", MAP 12033C0390G

REQUIRED BUILDING FRONT YARD - 0 FT. SETBACKS C-3: SIDE YARD — 0 FT.

REAR YARD — 0 FT. **DENSITY:** 16.1 UNITS PER ACRE

MAX. BUILDING HEIGHT: No. OF PROPOSED LOTS

STATE OF FLORIDA, COUNTY OF ESCAMBIA

C. WATSON IN 1906. ESCAMBIA COUNTY, FLORIDA.

DESCRIPTION: (OFFICIAL RECORDS BOOK 7448, PAGE 1108)

PARCEL 2:

DEDICATION:

BEFORE THE SUBSCRIBER PERSONALLY APPEARED	KNOW	N IO MI
TO BE THE INDIVIDUALS DESCRIBED HEREIN AND WHO EXECUTED THE FOREGOING AND INSTRUMENT AND	ACKNO	OWLEDGE
THAT THEY EXECUTED THE SAME FOR THE USES AND PURPOSES HEREIN SET FORTH. THEY ARE PERSON.	ALLY F	KNOWN
TO ME AND THEY DID NOT TAKE AN OATH. GIVEN UNDER MY HAND AND OFFICIAL SEAL THIS		DAY
OF 2016		

LOT 13 AND THE EAST 15 FEET OF LOT 12, BLOCK 86, EAST KING TRACT, BELMONT NUMBERING, CITY OF PENSACOLA

THE WEST THIRTY (30) FEET OF LOTS FOURTEEN (14), FIFTEEN (15), SIXTEEN (16) AND SEVENTEEN (17), BLOCK

THE LAND HEREIN DESCRIBED AND PLATTED HEREIN KNOWN AS "A" VILLAGE. HEREBY DEDICATE TO "A" VILLAGE

HOMEOWNERS ASSOCIATION, LLC, ALL RIGHTS OF WAY, UTILITY EASEMENTS AND DRAINAGE EASEMENTS AND DO HEREBY AUTHORIZE AND REQUEST THE FILING OF THIS PLAT IN THE PUBLIC RECORDS OF ESCAMBIA COUNTY, FLORIDA.

FRIN CURRIFR

EIGHTY-SIX (86), EAST KING TRACT, BELMONT NUMBERING, ACCORDING TO MAP OF SAID CITY COPYRIGHTED BY THOMAS

	MY COMMISSION EXPIRES:
ARY PUBLIC, STATE OF FLORIDA	MY COMMISSION NUMBER:

CERTIFICATE OF COUNTY CLERK:

I, ERNIE LEE MAGAHA, CLERK OF COURTS OF ESCAMBIA COUNTY, FLORIDA HEREBY CERTIFY THAT THIS PLAT COMPLIES WITH ALL THE REQUIREMENTS OF THE PLAT ACT CHAPTER 177 FLORIDA STATUTES AND THE SAME WAS RECORDED ON ____, 2016 IN PLAT BOOK ______ AT PAGE ______ OF

ERNIE LEE MAGAHA, CLERK OF COURTS ESCAMBIA COUNTY, FLORIDA

CITY COUNCIL CERTIFICATE:

I, ERICKA L. BURNETT, CITY CLERK OF THE CITY OF PENSACOLA, FLORIDA, HEREBY CERTIFY THAT THIS PLAT WAS PRESENTED TO THE CITY COUNCIL OF SAID CITY AT ITS MEETING HELD ON THE _____ ______, 2016, AND WAS APPROVED BY SAID COUNCIL.

CITY CLERK OF THE CITY OF PENSACOLA

CITY SURVEYOR'S STATEMENT

THIS PLAT HAS BEEN REVIEWED FOR CONFORMITY TO CHAPTER 177, FLORIDA STATUTES, BY THE UNDERSIGNED PROFESSIONAL SURVEYOR AND MAPPER FOR THE CITY OF PENSACOLA.

ROBIN L. WORKING PROFESSIONAL SURVEYOR & MAPPER LICENSE NO. 5878

NOT VALID WITHOUT THE SIGNATURE AND THE ORIGINAL RAISED SEAL OF A FLORIDA LICENSED SURVEYOR AND MAPPER

SEAL

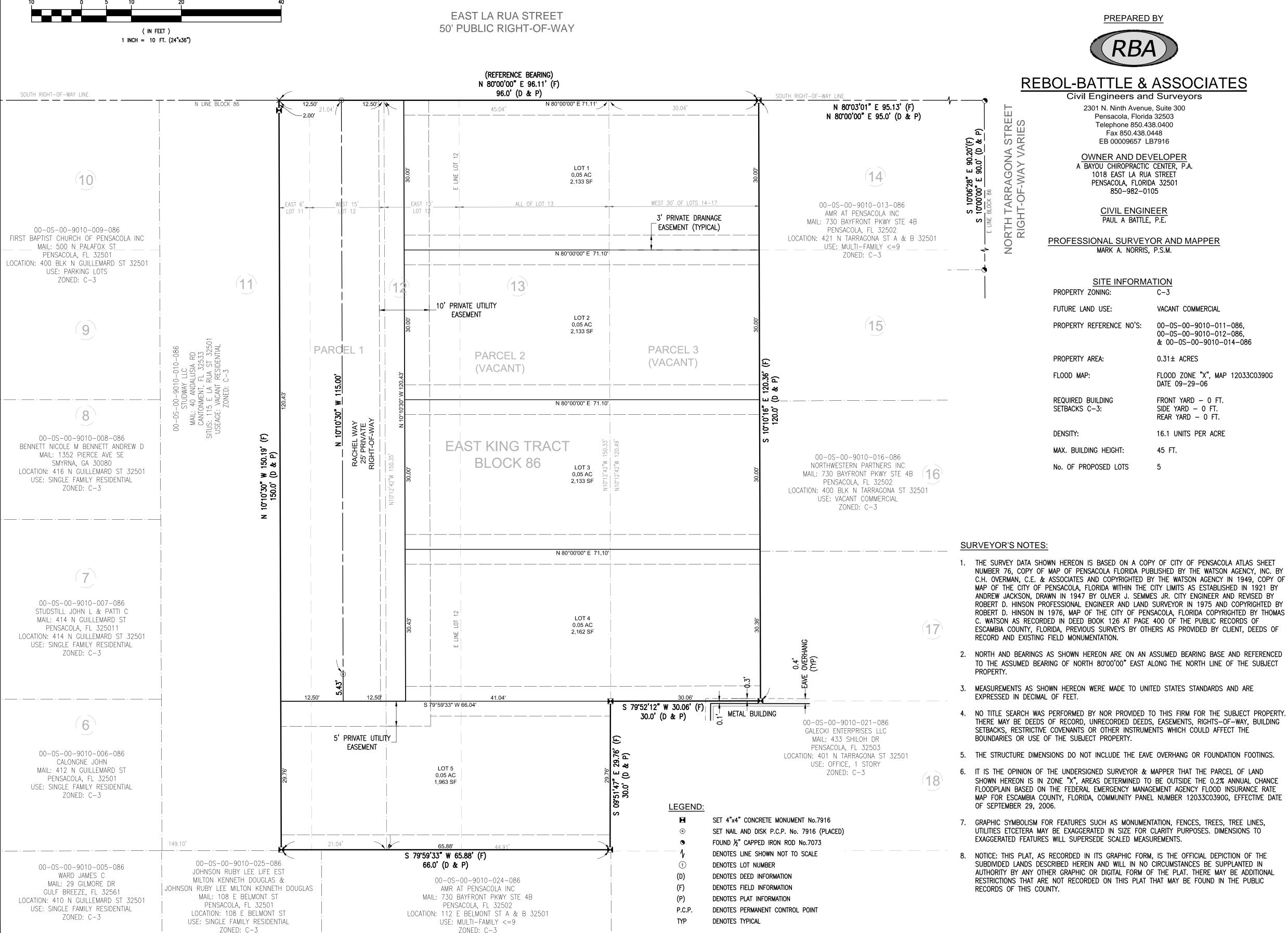
SURVEYOR'S CERTIFICATE:

I HEREBY CERTIFY THAT THE SURVEY SHOWN HERON WAS MADE UNDER MY RESPONSIBLE CHARGE AND MEETS THE STANDARDS OF PRACTICE AS SET FORTH BY THE FLORIDA BOARD OF PROFESSIONAL SURVEYORS AND MAPPERS IN CHAPTER 5J-17.050, 5J-17.051 AND 5J-17.052 FLORIDA ADMINISTRATIVE CODE, PURSUANT TO SECTION 472.027 FLORIDA STATUTES TO THE BEST OF MY KNOWLEDGE AND BELIEF, SIGNED THIS ____ ______, 2016.

MARK NORRIS, PSM PROFESSIONAL SURVEYOR & MAPPER LICENSE NO. 6211, LB 7916 REBOL-BATTLE & ASSOCIATES, LLC. 2301 N 9TH AVENUE, SUITE 300 PENSACOLA, FL 32503

NOT VALID WITHOUT THE SIGNATURE AND THE ORIGINAL RAISED SEAL OF A FLORIDA LICENSED SURVEYOR AND MAPPER

RESTRICTIVE	COVENANTS	FILED IN	OFFICIAL	RECORDS	B00K	_, PAGE_	·	
PLAT	BOOK	<u> </u>	,	PAGI	=			



HORIZONTAL SCALE